## PENNDOT PROJECT INFORMATION

McLaughlin Run Road Bridge #2 Replacement SR 3004, Section A16 Bridgeville Borough, Allegheny County









## **PROJECT TEAM**

#### Design Division

Direct questions to:

Rebecca Thompson– District Project Manager at 412-429-4945 Engineering District 11-0 45 Thoms Run Road Bridgeville PA 15017 or rebthompso@pa.gov

- Mark J.Young District Environmental Planning Manager
- Nick Krobot, P.E. Environmental Project Manager
- Press Office
  - Steve Cowan District Press Officer







## PURPOSE OF PRESENTATION & PROJECT INTRODUCTION

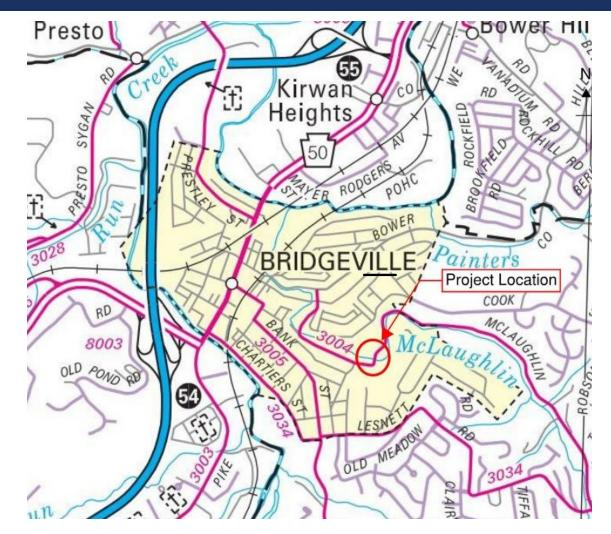
- SR 3004 Section AI6 (McLaughlin Run Road) Project
  - The purpose of this presentation is to introduce the project to the public, gather feedback, and present the proposed design.
  - The purpose of the project is to provide a sustainable crossing on SR 3004 (McLaughlin Run Road) over McLaughlin Run.







## **PROJECT LOCATION**







## PROPOSED PROJECT IMPROVEMENTS

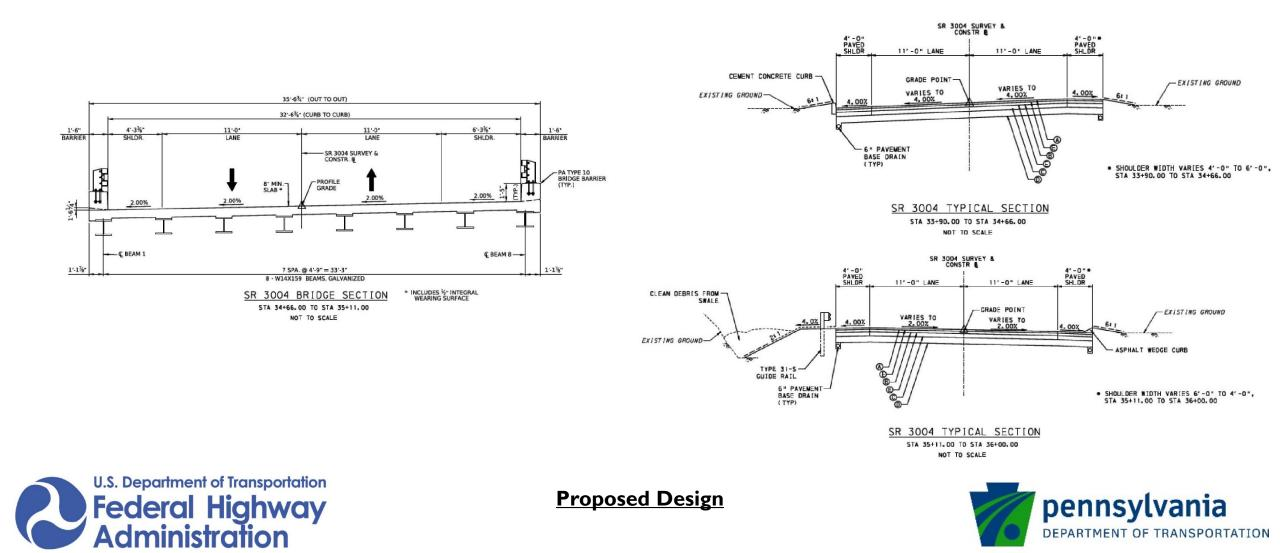
- Replace structure carrying SR 3004 over McLaughlin Run
- Reconstruct approach roadway on both sides of the structure
- Acquisition of Right-of-Way required for re-grading around structure replacement
  - Temporary Constructions Easements also needed
- Construction anticipated to begin in 2025
  - Road will be closed and detoured during construction
  - Proposed detour is approximately 5.5 miles

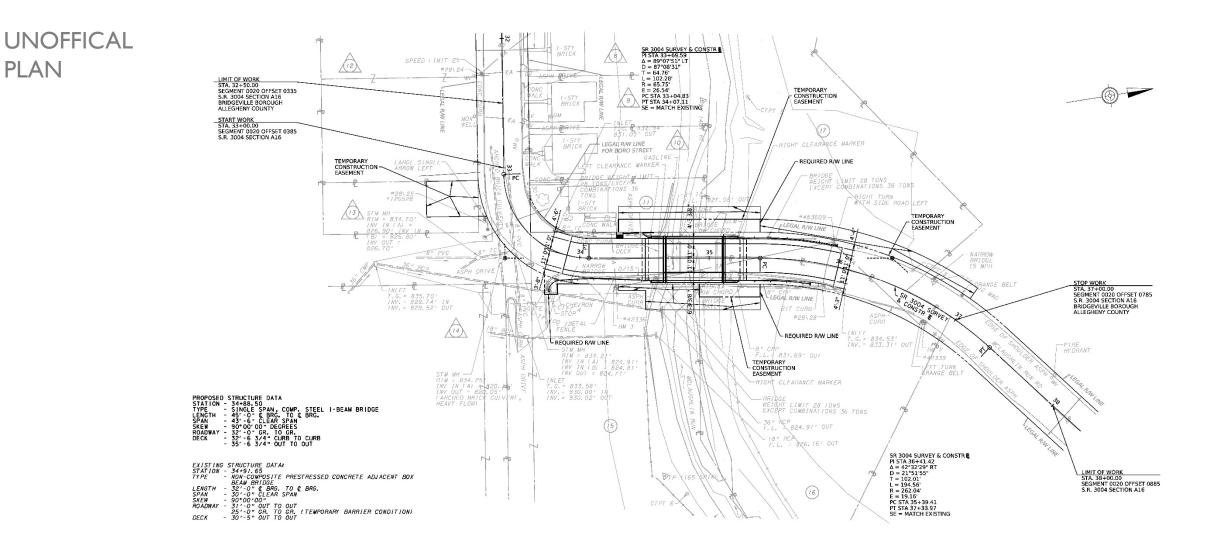






#### UNOFFICIAL





U.S. Department of Transportation Federal Highway Administration

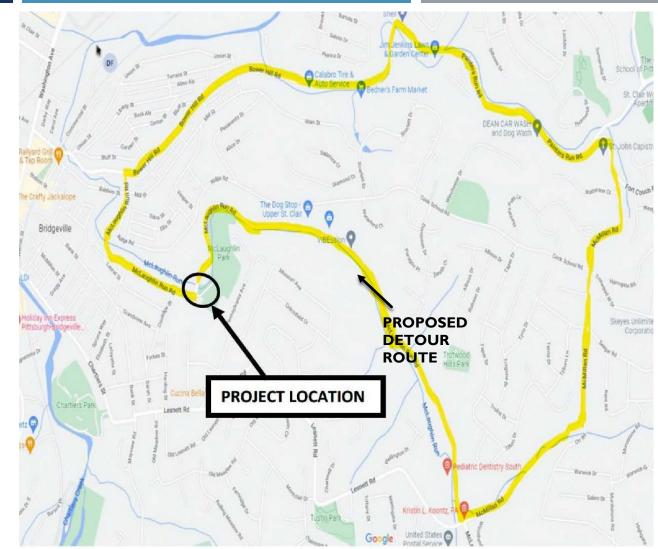
PLAN

Proposed Design SR 3004, Section AI6



#### Proposed Detour Detour Route

- McLaughlin Run Road to
- Bower Hill Road to
- Painters Run Road to
- McMillan Road to
- McLaughlin Run Road
- Approx. 5.5 Total Miles



#### Proposed SR 3004 Detour





## MC LAUGHLIN RUN PARK-SECTION 4(F)/6(F)

#### Environmental Impacts: Section 4(f)/6(f)

- The entire boundary of McLaughlin Run Park has been identified as a Section 6(f) property based on use of Land and Water Conservation Funds (LWCF) for improvements to the park.
- LWCF and the Section 6(f) legislation protects land acquired or improved with LWCF.
- The PA Department of Conservation and Natural Resources (DCNR) has been delegated authority by the National Parks Service (NPS) for regulation of LWCF properties and projects impacting them.
- PennDOT is coordinating with the regulatory agencies regarding the proposed Section 6(f) impacts.

- McLaughlin Run Park is also protected by Section 4(f) the legislation protects publicly owned parks, recreational areas, wildlife and waterfowl refuges, or public and private historical sites.
- To accommodate the proposed guiderail radius and temporary construction activities at McLaughlin Run Park, the following right of way impacts are proposed:
  - I 60.62 Square Feet right of way (for guiderail radius)
  - 934 Square Feet of temporary construction easement (Temporary Construction impacts are for less than a six month duration)
  - The "use" of McLaughlin Run Park is being considered de minimus as is does not appear to adversely affect the features, attributes, or qualities that qualify McLaughlin Run Park for protection under Section 4(f)
- Under Section 4(f), the public must be afforded an opportunity to review and comment on the effects of the project on the protected activities, features, and attributes of the property.





# NATIONAL ENVIRONMENTAL POLICY ACT

Public outreach begins with PennDOT Connects and extends into the **NEPA** (National Environmental Policy Act) process:

- PennDOT Connects is a project planning and development approach that engages local and planning partners by collaborating with stakeholders before project scopes are developed.
- NEPA requires agencies to integrate environmental values into their decision-making processes by considering the environmental impacts of their proposed actions and reasonable alternatives to those actions
- NEPA also includes public involvement activities and gathering feedback from the public
- This PowerPoint presentation is part of District 11-0's coordination with the public to obtain feedback on the project and to meet NEPA requirements.

# Umbrella

NEPA

- Public Involvement
- Cultural Resources Archaeological and Historic Preservation
- Aquatic Resources Streams and Wetlands
- Navigable Waterways
- Highway Traffic Noise
- Hazardous and Residual Waste Sites
- Threatened and Endangered Species

### Socioeconomic Impacts

- Environmental Justice
- Agricultural Resources
- Section 4(f) / Section 2002 Parks and Historic Properties
- Recreational Grants Section 6(f) / Project 70 / Project 500
- Waterway Permitting
- Erosion and Sedimentation / NPDES Permitting
- And More



## PROJECT SURVEY

### PLEASE COMPLETE THE PROJECT SURVEY

- The project survey can be found on the project website.
- Click the tile under Resources labeled "Submit Comments" on the right side of the screen.





