

PROJECT LOCATION MAP

LEGEND

NOT TO SCALE



PROJECT LOCATION

SR 3017 (BRIDGE STREET) OVER LACKAWANNA RIVER OLD FORGE, LACKAWANNA COUNTY BRIDGE REHABILITATION PROJECT



THE PENNSYLVANIA DEPARTMENT OF TRANSPORTATION IS IN THE PRELIMINARY ENGINEERING PHASE FOR THE REHABILITATION OF A BRIDGE STRUCTURE ALONG STATE ROUTE 3017 (BRIDGE STREET) SPANNING OVER LACKAWANNA RIVER.

PENNDOT BRIDGE INSPECTIONS HAVE REVEALED THAT THE EXISTING BRIDGE IS IN SATISFACTORY CONDITION. BRIDGE SUPERSTRUCTURE REPAIRS, BRIDGE PAINTING, ABUTMENT REPAIRS AND SAFETY IMPROVEMENTS ARE PROPOSED.

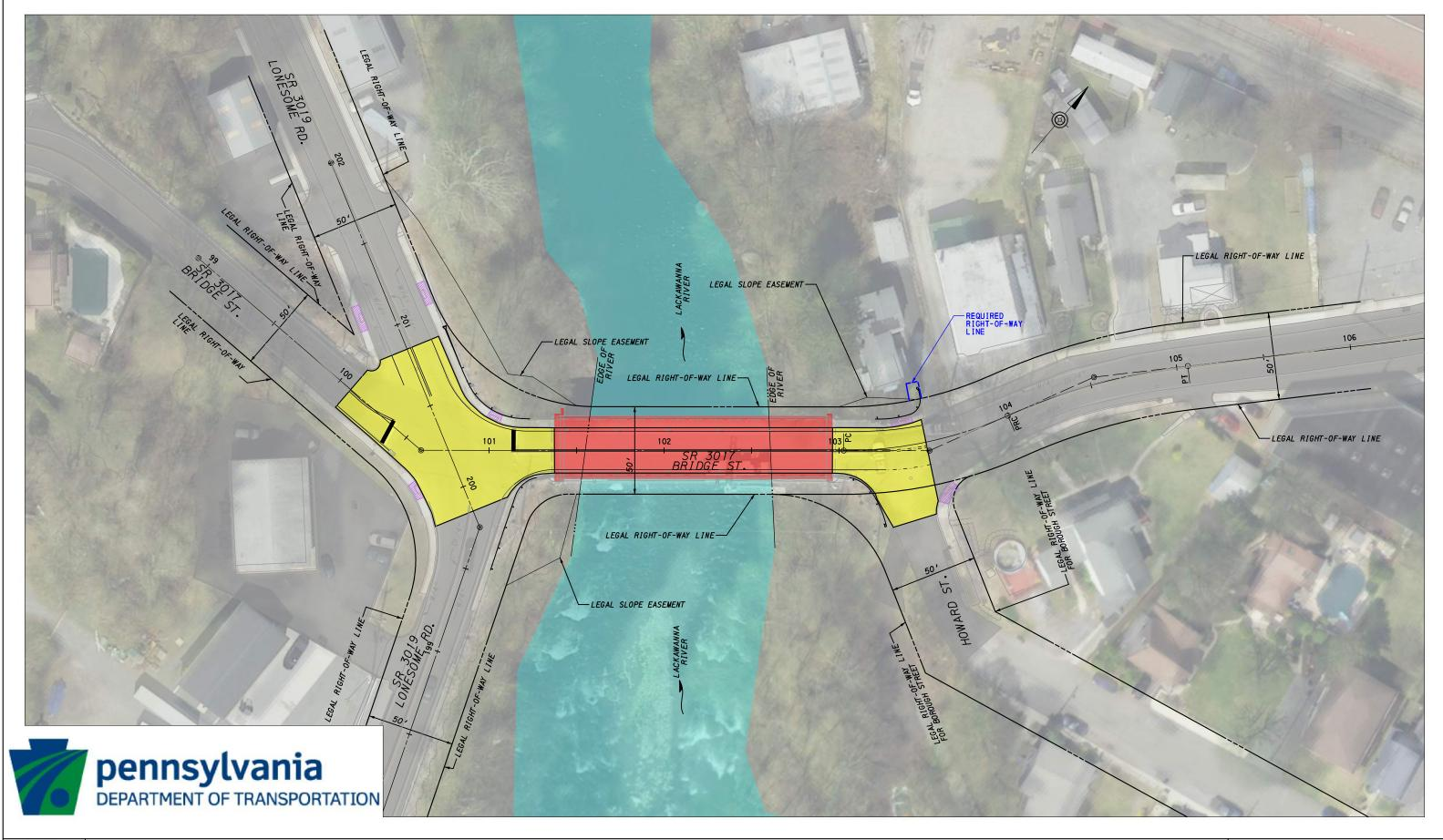
CONSTRUCTION IS ANTICIPATED TO BEGIN IN EARLY 2024 AND WILL TAKE APPROXIMATELY 12 MONTHS TO COMPLETE.

BRIDGE STREET WILL BE CLOSED TO ALL VEHICULAR TRAFFIC AT THE PROJECT LOCATION DURING CONSTRUCTION. HOWEVER, THE SITE WILL REMAIN OPEN TO PEDESTRIANS. ACCESS TO ALL RESIDENTIAL PROPERTIES AND BUSINESSES WILL BE MAINTANED.

A DETOUR WILL BE POSTED DURING CONSTRUCTION. THE TRUCK DETOUR WILL UTILIZE LONESOME ROAD, MAIN STREET, N. THIRD STREET, MOOSIC ROAD, AND S. MAIN STREET. THIS POSTED DETOUR IS APPROXIMATELY 3.1 MILES IN LENGTH. THE PASSENGER VEHICLE DETOUR WILL UTILIZE LONESOME ROAD AND S. MAIN STREET. THIS POSTED DETOUR IS APPROXIMATELY 0.6 MILES IN LENGTH.

IF YOU HAVE ANY QUESTIONS ABOUT THIS PROJECT, PLEASE CONTACT:

AMY M. LOLLI
PENNDOT PROJECT MANAGER
PENNSYLVANIA DEPARTMENT OF TRANSPORTATION, DISTRICT 4-0
PHONE: 570-614-2958
EMAIL: AMLOLLI@PA.GOV





LEGEND: PROPOSED STRUCTURE
PROPOSED MILL AND OVERLAY
WATER
EXISTING PAVEMENT -

EXISTING ADA RAMP TO REMAIN

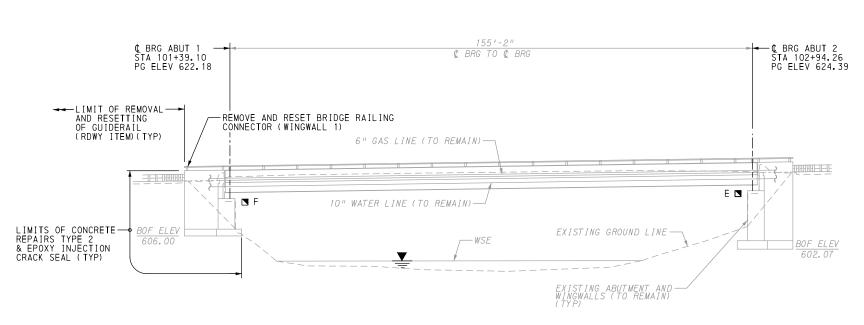
PROPOSED R/W OR EASEMENT LINE
EXISTING R/W LINE

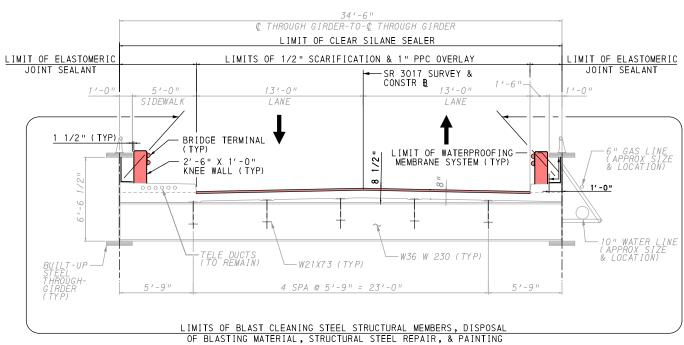
SR 3017, SECTION D50
OVER LACKAWANNA RIVER
BRIDGE REHABILITATION
OLD FORGE BOROUGH, LACKAWANNA COUNTY





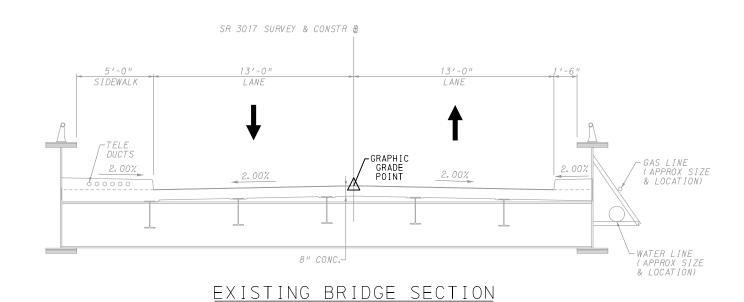


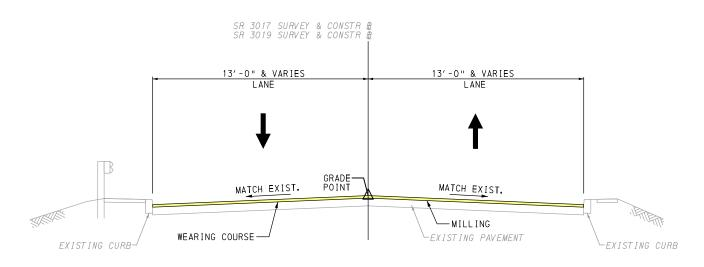




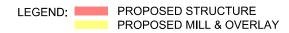
PROPOSED BRIDGE ELEVATION VIEW

PROPOSED BRIDGE SECTION





PROPOSED APPROACH ROADWAY SECTION







SR 3017, SECTION D50
OVER LACKAWANNA RIVER
BRIDGE REHABILITATION
OLD FORGE BOROUGH, LACAKAWANNA COUNTY

