Detour Exhibits for Traffic Control Plan (TCP) Stages 1, 2, & 2A.1-5

- 1. Stage 1A Market Street PECO Utility Conduit Work (30th Street through traffic closure)
 - Vehicle & Truck Detour Routes a. Figure 1
- 2. Stage 2A & 2B Market Street Bridge Closure Detour Routes (Market Street closed from Schuylkill Avenue West to 23rd Street)
 - a. Figure 2 **Detour Routes**
 - b. Figure 3 **Truck Detour Routes**
 - c. Figure 4 Access to / from I-76
 - d. Figure 5 Pedestrian / Bicycle Detour Routes
- 3. Stage 2A.1-5 I-76 Eastbound and Westbound Closure Detour Routes (Market Street Bridge remains closed, I-76 East and West closed from Arch Street to Chestnut Street, intersection of Schuylkill Avenue West and Market Street closed)
 - **Local Road Detour Routes** a. Figure 6
 - b. Figure 7 Local Road Truck Detour Routes
 - c. Figure 8 I-76 Detour Routes
 - d. Figure 9 I-76 Alternate Detour Routes
 - e. Figure 10 I-76 Closure Access to 30th Street Station
 - I-76 Closure Local Access to 30th Street Station f. Figure 11







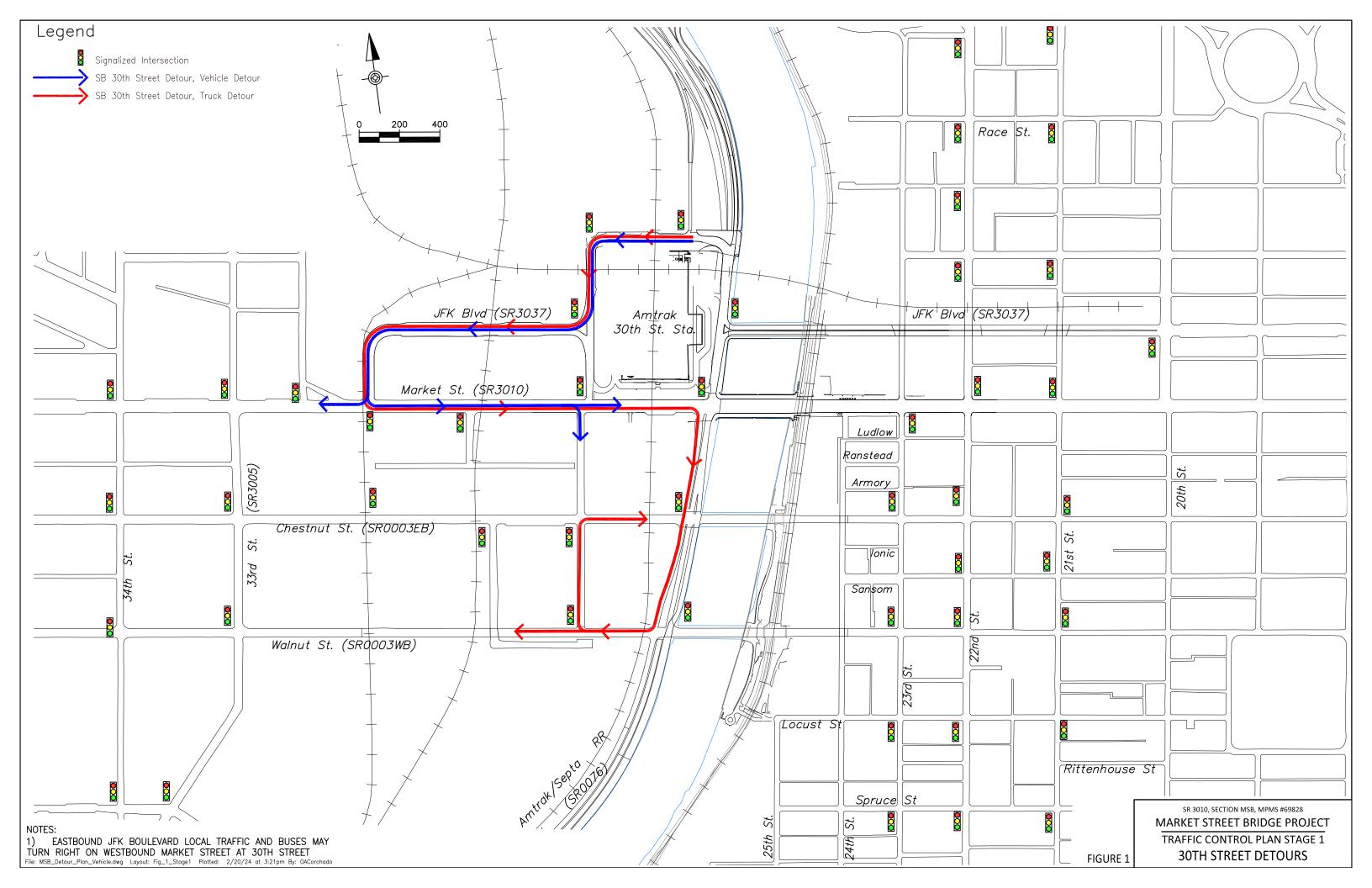
SR3010, Section MSB, Philadelphia County **Traffic Technical Support Data**

- 1. Stage 1A Market Street PECO Utility Conduit Work (30th Street through traffic closure)
 - a. Figure 1 Vehicle & Truck Detour Routes









SR3010, Section MSB, Philadelphia County **Traffic Technical Support Data**

- 2. Stage 2A & 2B Market Street Bridge Closure Detour Routes (Market Street closed from Schuylkill Avenue West to 23rd Street)
 - **Detour Routes** a. Figure 2

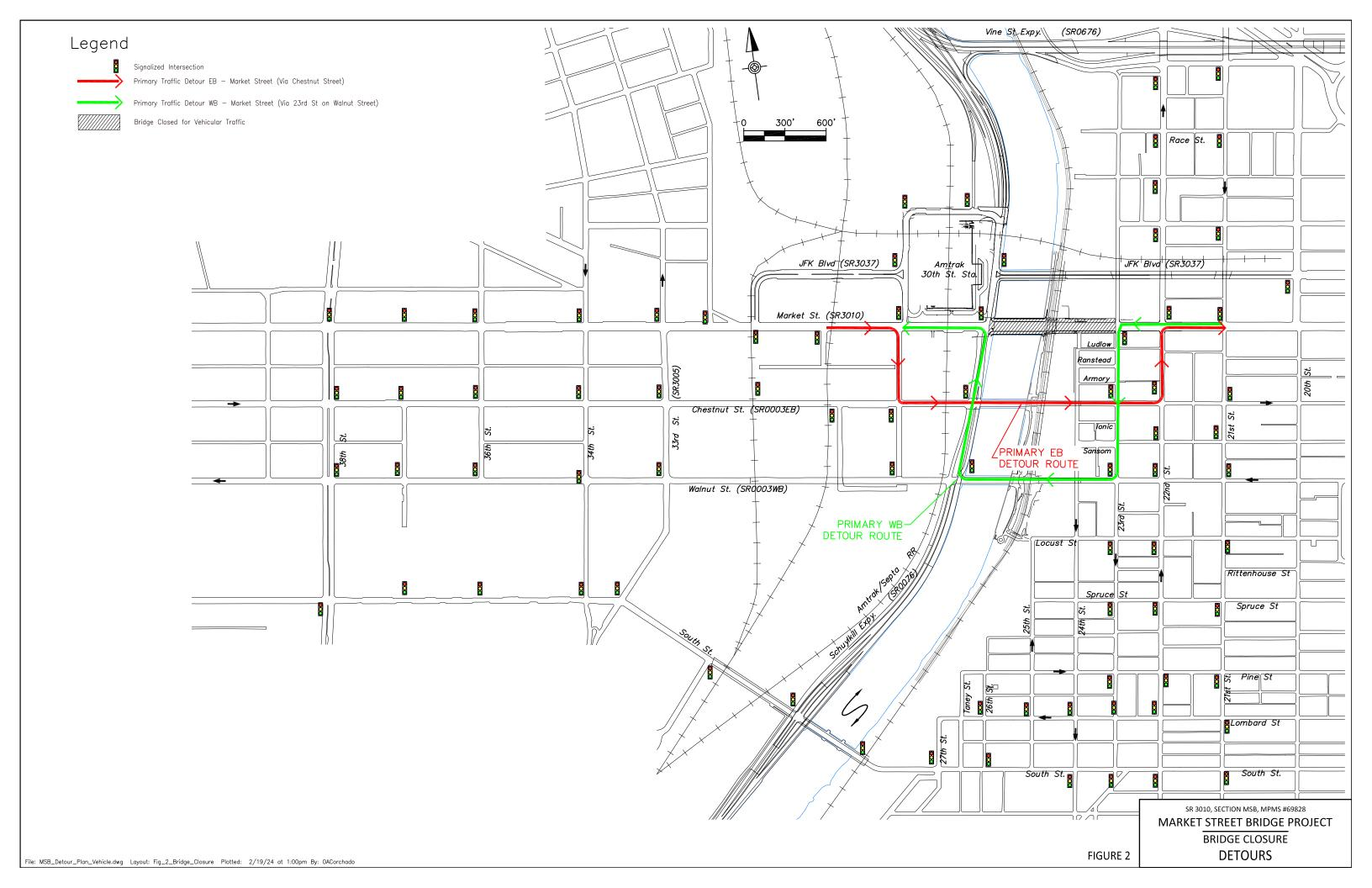
 - b. Figure 3
 c. Figure 4
 d. Figure 5

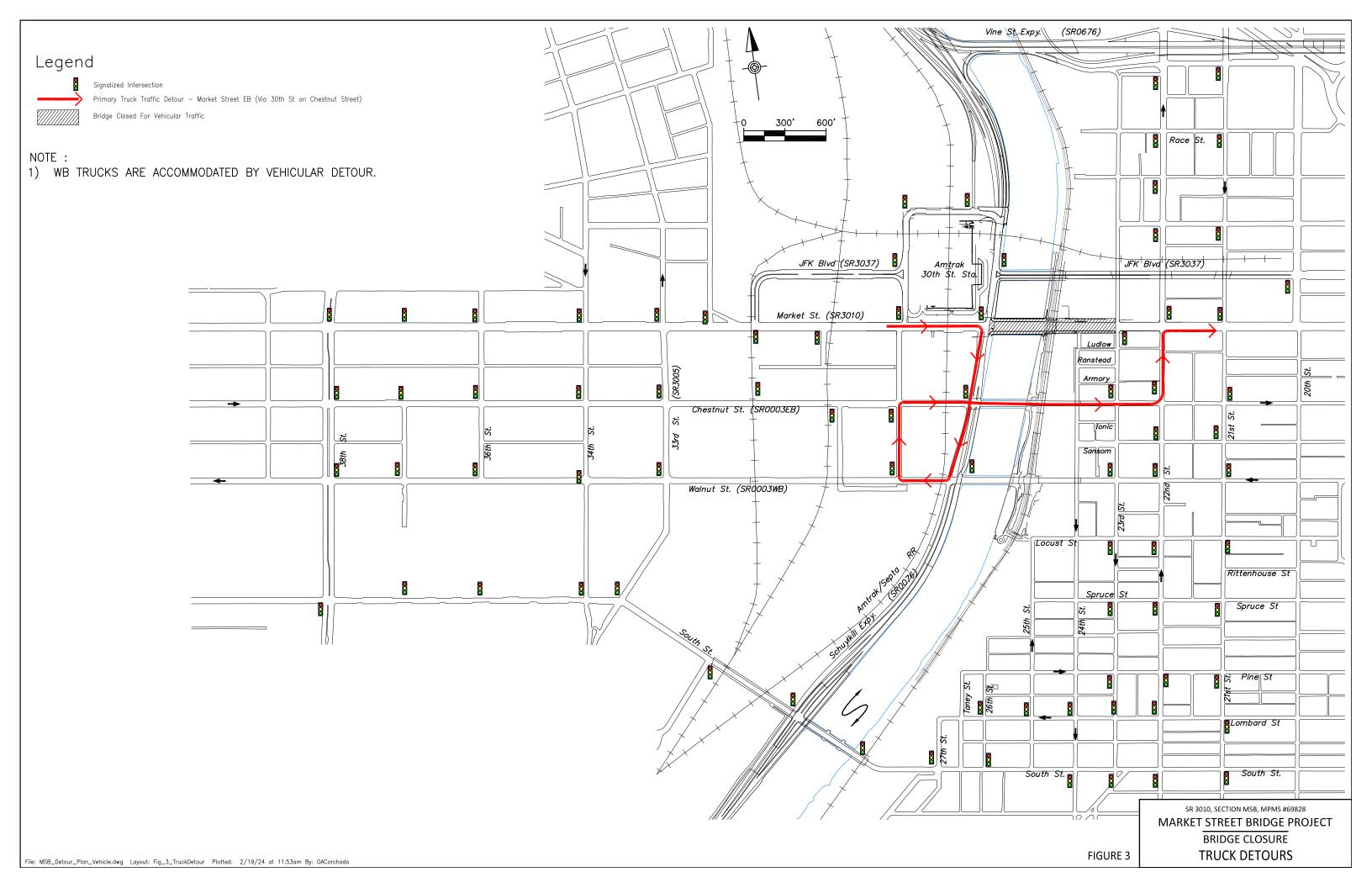
 Truck Detour Routes
 Access to / from I-76
 Pedestrian / Bicycle Detour Routes

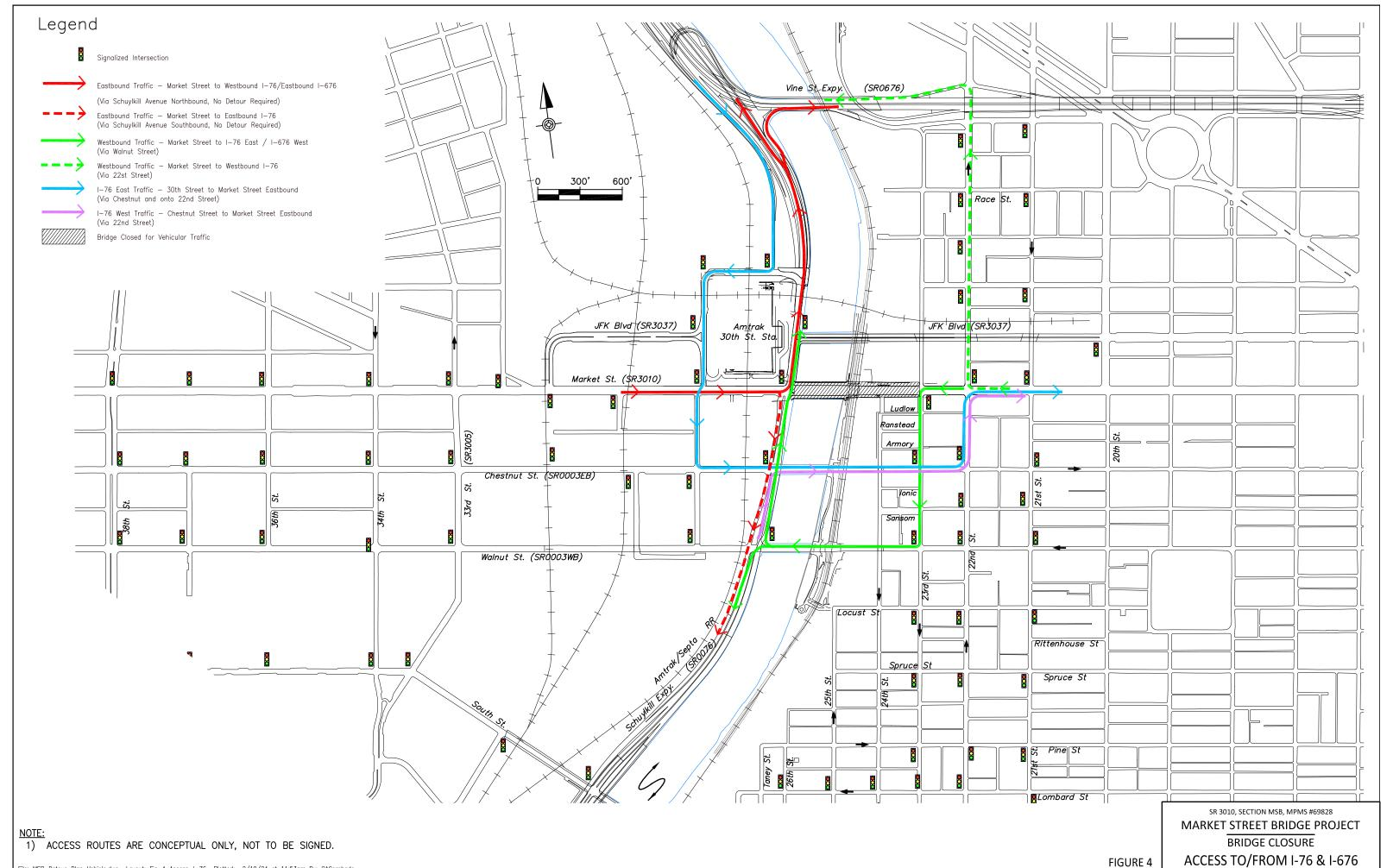




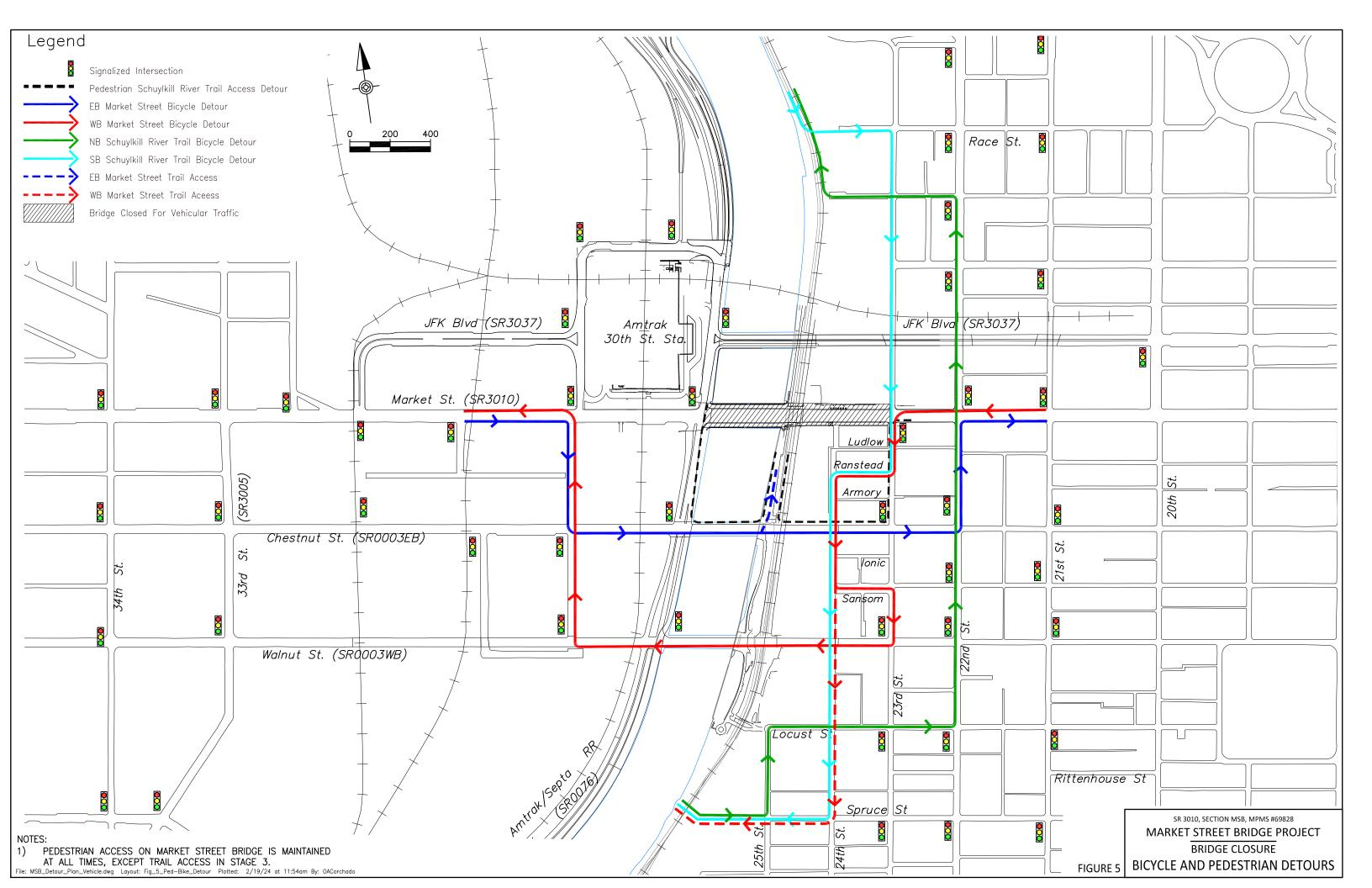








File: MSB_Detour_Plan_Vehicle.dwg Layout: Fig_4_Access-I-76 Plotted: 2/19/24 at 11:53am By: OACorchado



SR3010, Section MSB, Philadelphia County **Traffic Technical Support Data**

3. Stage 2A.1-5 - I-76 Eastbound and Westbound Closure Detour Routes (Market Street Bridge remains closed, I-76 East and West closed from Arch Street to Chestnut Street, intersection of Schuylkill Avenue West and Market Street closed)

a. Figure 6 Local Road Detour Routes

b. Figure 7c. Figure 8Local Road Truck DI-76 Detour Routes Local Road Truck Detour Routes

d. Figure 9 I-76 Alternate Detour Routes

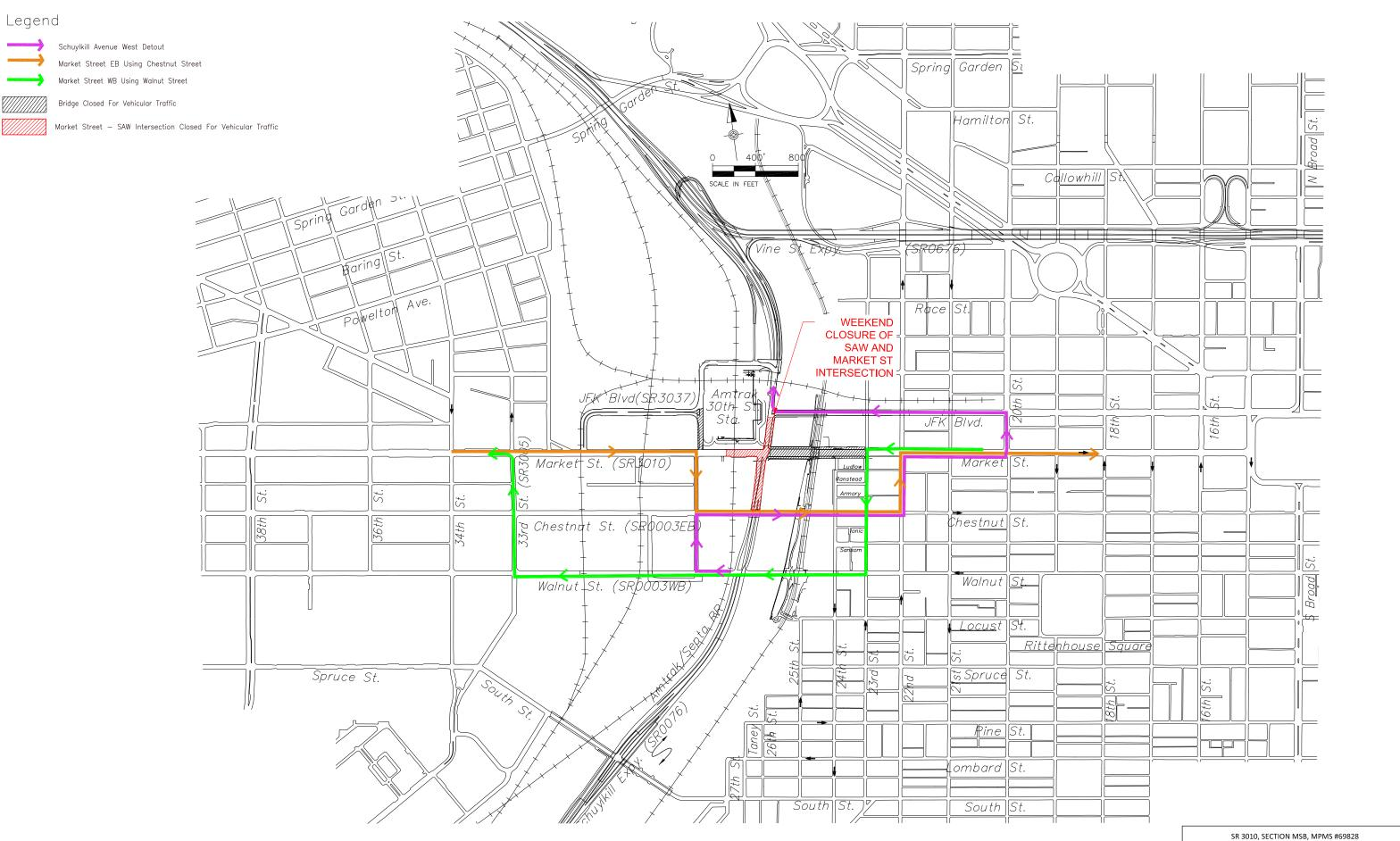
e. Figure 10 I-76 Closure Access to 30th Street Station

f. Figure 11 I-76 Closure Local Access to 30th Street Station









MARKET STREET BRIDGE PROJECT BRIDGE, INTERSECTION & I-76 CLOSURE LOCAL ROAD DETOURS

